Dabob Bay

Annual Shellfish Growing Area Review



Prepared By: Patrick Biondo

Area: Dabob Bay

Year Ending: December 31, 2024

Classification: Approved

Activities in the Growing Area in 2024

The growing area was sampled six times in accordance with the National Shellfish Sanitation Program (NSSP) Systematic Random Sampling criteria. Jefferson County Environmental Health received EPA National Estuary Program funds for onsite septic system repair, replacement, and decommissioning/abatement in areas with the potential to affect the growing area.

Analytical Results of Water Samples

Table 1 summarizes the results of the last 30 samples collected from the area. This summary shows that all stations pass the NSSP water quality standard.

Change in Actual Pollution Sources that Impact the Growing Area

We currently have no information indicating that the area has new sources of pollution.

Classification Status

\boxtimes	Well within the classification standards
	Meets standards, but threatened with downgrade in classification
	Fails to meet current classification standards

Remarks and Recommendations

Table 1 shows that all stations meet the NSSP water quality standard for an Approved classification and the area is correctly classified.

TABLE 1. Summary of Marine Water Data (SRS) for the Dabob Bay Growing Area

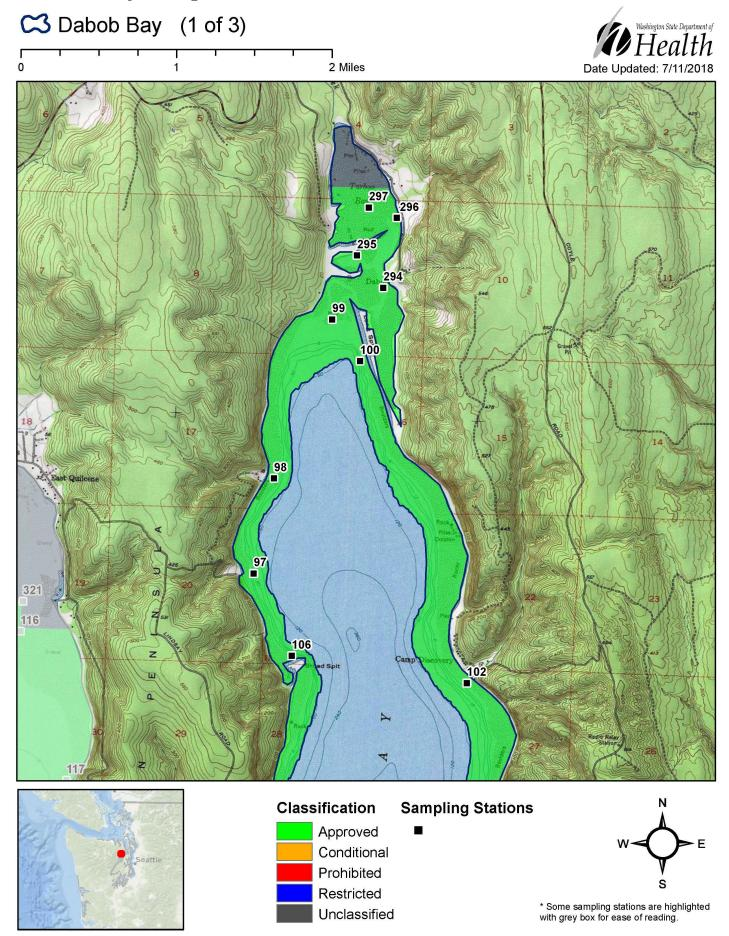
Sampling Event Type: Regulatory
Maximum Number of Samples: 30

Tides Included: All

Station Number	Classification	Date Range	Range (FC/100mL)	Geomean (FC/100mL)	Est. 90 th Percentile (FC/100mL)	Meets Standard
96	Approved	1/13/2020 - 11/21/2024	1.7 - 13.0	1.8	2.9	Υ
97	Approved	1/13/2020 - 11/21/2024	1.7 - 4.0	1.8	2.2	Υ
98	Approved	1/13/2020 - 11/21/2024	1.7 - 13.0	2.2	4.0	Υ
99	Approved	1/13/2020 - 11/21/2024	1.7 - 7.8	1.9	2.9	Υ
100	Approved	1/13/2020 - 11/21/2024	1.7 - 4.5	1.9	2.7	Υ
102	Approved	1/13/2020 - 11/21/2024	1.7 - 7.8	1.9	2.8	Υ
105	Approved	1/13/2020 - 11/21/2024	1.7 - 7.8	1.9	3.0	Υ
106	Approved	1/13/2020 - 11/21/2024	1.7 - 2.0	1.7	1.8	Υ
107	Approved	1/13/2020 - 11/21/2024	1.7 - 350.0	2.2	7.7	Υ
109	Approved	1/13/2020 - 11/21/2024	1.7 - 6.8	1.9	2.7	Υ
110	Approved	1/13/2020 - 11/21/2024	1.7 - 6.1	1.8	2.4	Υ
111	Approved	1/13/2020 - 11/21/2024	1.7 - 11.0	1.9	3.0	Υ
112	Approved	1/13/2020 - 11/21/2024	1.7 - 13.0	1.9	3.2	Υ
113	Approved	1/13/2020 - 11/21/2024	1.7 - 23.0	2.0	4.2	Υ
294	Approved	1/28/2020 - 11/20/2024	1.7 - 79.0	3.4	14.7	Υ
295	Approved	1/28/2020 - 11/20/2024	1.7 - 130.0	2.3	6.5	Υ
296	Approved	1/28/2020 - 11/20/2024	1.7 - 110.0	2.6	7.4	Υ
297	Approved	1/28/2020 - 11/20/2024	1.7 - 110.0	2.9	10.2	Υ

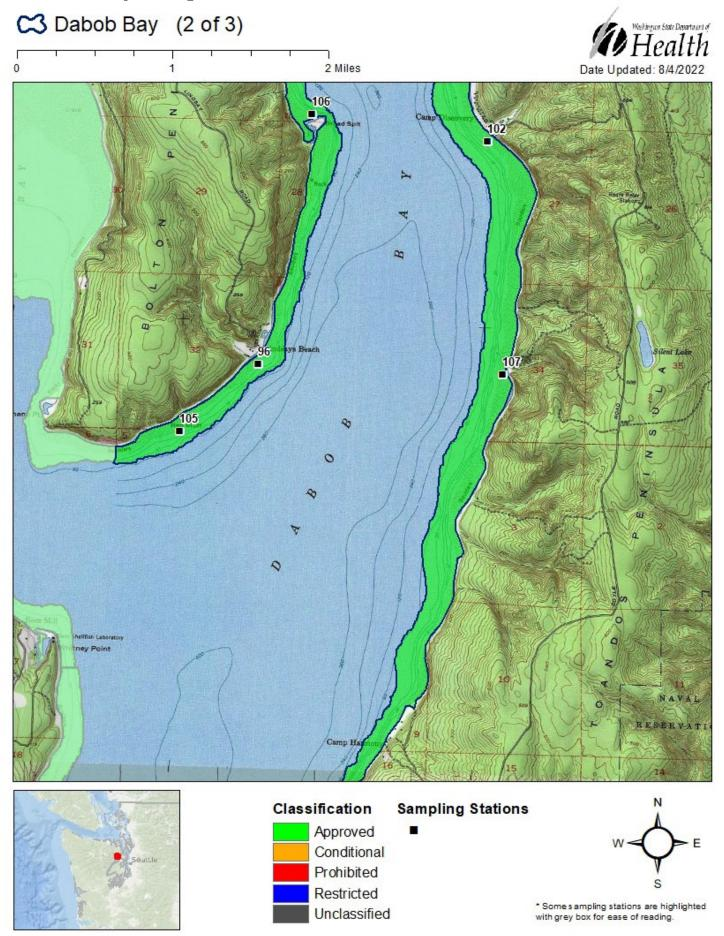
The standard for approved shellfish growing waters is fecal coliform geometric mean not greater than 14 organisms/ 100 mL with an estimated 90th percentile not greater than 43 organisms/ 100 mL. The above table shows bacteriological results in relation to program standards.

MAP 1. Dabob Bay Growing Area



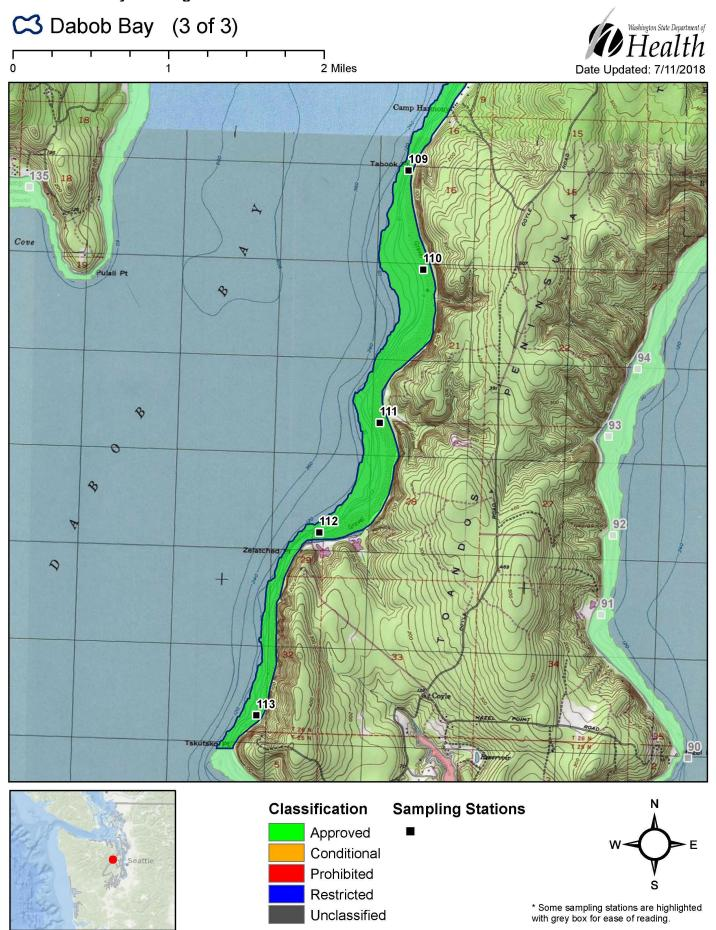
Page 3 of 5 — Shellfish Growing Area Section 360-236-3330

MAP 2. Dabob Bay Growing Area



Page 4 of 5 — Shellfish Growing Area Section 360-236-3330

MAP 3. Dabob Bay Growing Area



Page 5 of 5 — Shellfish Growing Area Section 360-236-3330