

Prepared By: Michael Ulrich Area: East Passage Year Ending: December 31, 2024 Classification: Approved, Prohibited

# Activities in the Growing Area in 2024

The growing area was sampled six times in accordance with the National Shellfish Sanitation Program (NSSP) Systematic Random Sampling criteria. A routine three-year shoreline evaluation was completed and no new or changes in pollution sources were identified. A reliability evaluation of the Vashon Island WWTP was completed. No changes to the classification were needed. A comprehensive evaluation report is in the central growing area file.

Sampling at Marine Station 380 was stopped due to its location, marine water quality, and the relationship with neighboring stations.

## **Analytical Results of Water Samples**

Table 1 summarizes the results of the last 30 samples collected from the area. This summary shows that all stations pass the NSSP water quality standard.

## Change in Actual Pollution Sources that Impact the Growing Area

We currently have no information indicating that the area has new sources of pollution.

#### **Classification Status**

Well within the classification standards

Meets standards, but threatened with downgrade in classification

Fails to meet current classification standards

#### **Remarks and Recommendations**

Table 1 shows that all stations meet the NSSP water quality standard for an Approved classification and the area is correctly classified.

Page 1 of 7 - Shellfish Growing Area Section 360-236-3330

To request this document in another format, call 1-800-525-0127. Deaf or hard of hearing customers, please call 711 (Washington Relay) or email <u>doh.information@doh.wa.gov</u>.

## TABLE 1. Summary of Marine Water Data (SRS) for the East Passage Growing Area

Sampling Event Type: Regulatory

Maximum Number of Samples: 30

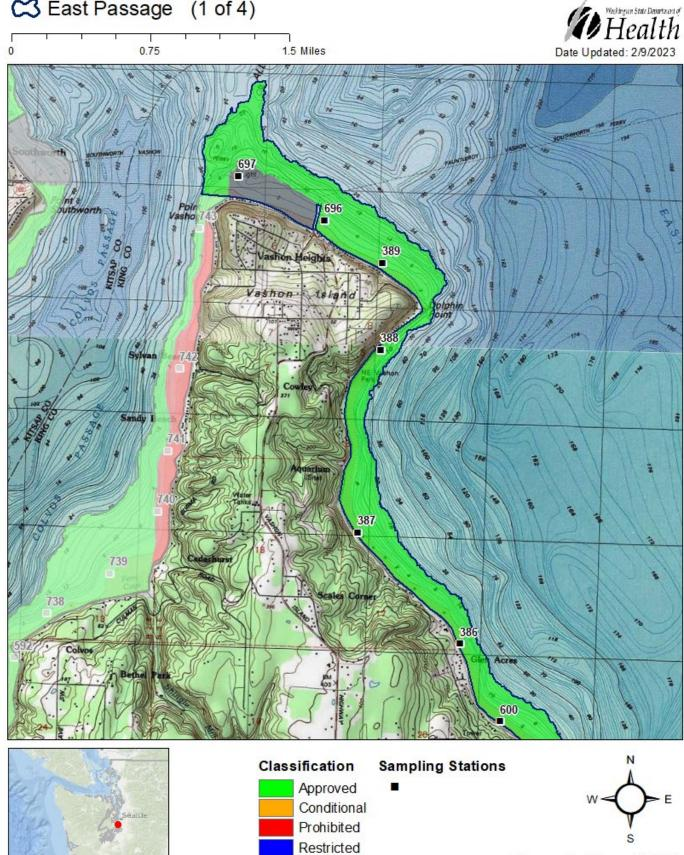
Tides Included: All

| Station<br>Number | Classification | Date Range             | Range<br>(FC/100mL) | Geomean<br>(FC/100mL) | Est. 90 <sup>th</sup><br>Percentile<br>(FC/100mL) | Meets<br>Standard |
|-------------------|----------------|------------------------|---------------------|-----------------------|---|-------------------|
| 375               | Approved       | 2/20/2020 - 12/12/2024 | 1.7 - 23.0          | 2.0                   | 4.2   | Y                 |
| 376               | Approved       | 2/20/2020 - 12/12/2024 | 1.7 - 5.6           | 1.9                   | 2.7   | Y                 |
| 377               | Approved       | 2/20/2020 - 12/12/2024 | 1.7 - 4.5           | 1.9                   | 2.6   | Y                 |
| 378               | Approved       | 2/20/2020 - 12/12/2024 | 1.7 - 4.0           | 1.8                   | 2.2   | Y                 |
| 379               | Approved       | 2/20/2020 - 12/12/2024 | 1.7 - 49.0          | 2.0                   | 4.7   | Y                 |
| 381               | Approved       | 2/20/2020 - 12/12/2024 | 1.7 - 23.0          | 2.2                   | 4.5   | Y                 |
| 382               | Approved       | 2/20/2020 - 12/12/2024 | 1.7 - 23.0          | 2.0                   | 3.9   | Y                 |
| 383               | Approved       | 2/20/2020 - 12/12/2024 | 1.7 - 13.0          | 2.0                   | 3.8   | Y                 |
| 384               | Approved       | 2/20/2020 - 12/12/2024 | 1.7 - 6.8           | 1.9                   | 2.8   | Y                 |
| 385               | Approved       | 2/20/2020 - 12/12/2024 | 1.7 - 11.0          | 2.0                   | 3.6   | Y                 |
| 386               | Approved       | 2/20/2020 - 12/12/2024 | 1.7 - 33.0          | 2.0                   | 4.3   | Y                 |
| 387               | Approved       | 2/20/2020 - 12/12/2024 | 1.7 - 7.8           | 1.8                   | 2.6   | Y                 |
| 388               | Approved       | 2/20/2020 - 12/12/2024 | 1.7 - 4.0           | 1.8                   | 2.2   | Y                 |
| 389               | Approved       | 2/20/2020 - 12/12/2024 | 1.7 - 11.0          | 2.0                   | 3.5   | Y                 |
| 390               | Approved       | 2/20/2020 - 12/12/2024 | 1.7 - 11.0          | 2.0                   | 3.6   | Y                 |
| 391               | Approved       | 2/20/2020 - 12/12/2024 | 1.7 - 23.0          | 2.0                   | 3.9   | Y                 |
| 392               | Approved       | 2/20/2020 - 12/12/2024 | 1.7 - 49.0          | 2.6                   | 7.1   | Y                 |
| 393               | Approved       | 2/20/2020 - 12/12/2024 | 1.7 - 79.0          | 2.5                   | 7.0   | Y                 |
| 394               | Approved       | 2/20/2020 - 12/12/2024 | 1.7 - 11.0          | 2.1                   | 3.7   | Y                 |
| 395               | Approved       | 2/20/2020 - 12/12/2024 | 1.7 - 79.0          | 2.7                   | 8.9   | Y                 |
| 600               | Approved       | 2/20/2020 - 12/12/2024 | 1.7 - 33.0          | 2.2                   | 5.1   | Y                 |
| 647               | Approved       | 4/16/2020 - 12/12/2024 | 1.7 - 23.0          | 2.6                   | 7.4   | Y                 |

| Station<br>Number | Classification | Date Range              | Range<br>(FC/100mL) | Geomean<br>(FC/100mL) | Est. 90 <sup>th</sup><br>Percentile<br>(FC/100mL) | Meets<br>Standard |
|-------------------|----------------|-------------------------|---------------------|-----------------------|---|-------------------|
| 676               | Approved       | 2/20/2020 - 12/12/2024  | 1.7 - 33.0          | 2.2                   | 5.3   | Y                 |
| 696               | Approved       | 2/20/2020 - 12/12/2024  | 1.7 - 17.0          | 2.1                   | 4.4   | Y                 |
| 675               | Prohibited     | 2/20/2020 - 12/12/2024  | 1.7 - 7.8           | 2.0                   | 3.2   | Y                 |
| 697               | Unclassified   | 11/14/2019 - 12/12/2024 | 1.7 - 7.8           | 2.0                   | 3.3   | Y                 |

The standard for approved shellfish growing waters is fecal coliform geometric mean not greater than 14 organisms/ 100 mL with an estimated 90th percentile not greater than 43 organisms/ 100 mL. The above table shows bacteriological results in relation to program standards.

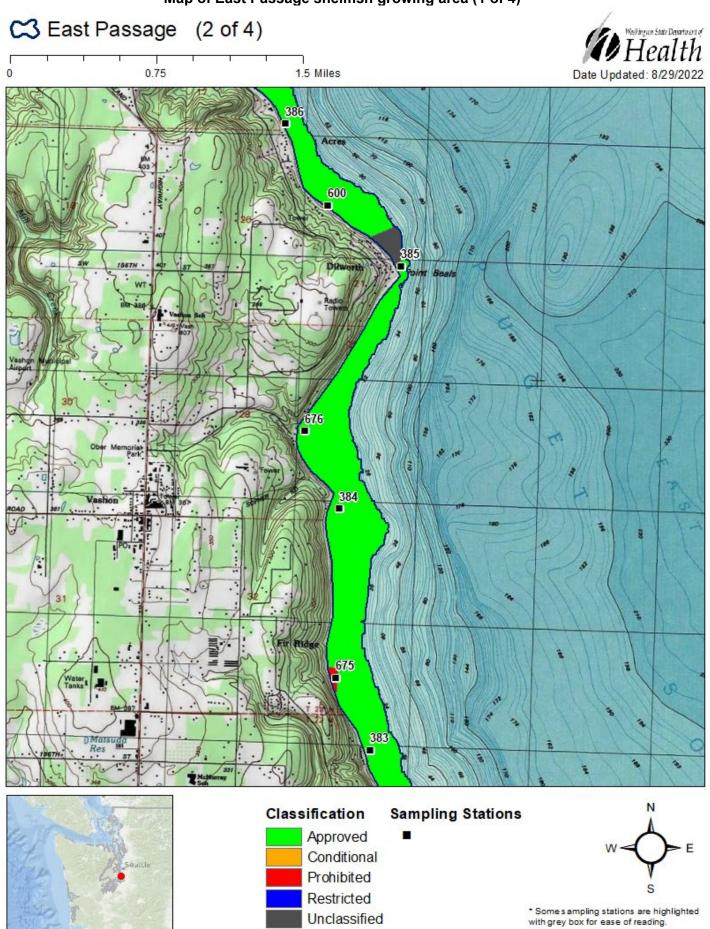
C3 East Passage (1 of 4)



Unclassified

\* Some sampling stations are highlighted with grey box for ease of reading.

Page 4 of 7 - Shellfish Growing Area Section 360-236-3330




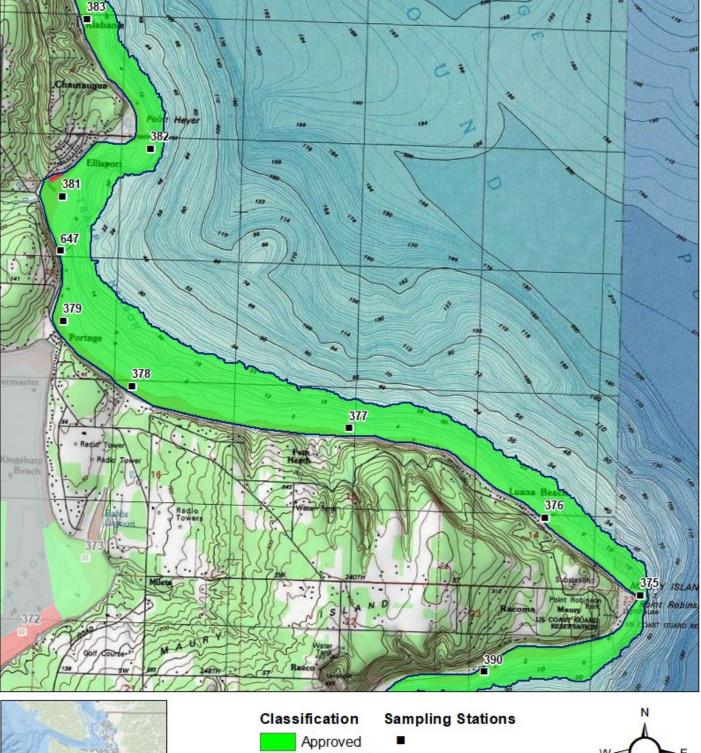
Page 5 of 7 - Shellfish Growing Area Section 360-236-3330

C3 East Passage (3 of 4)

0

0.75





Conditional Prohibited

Restricted

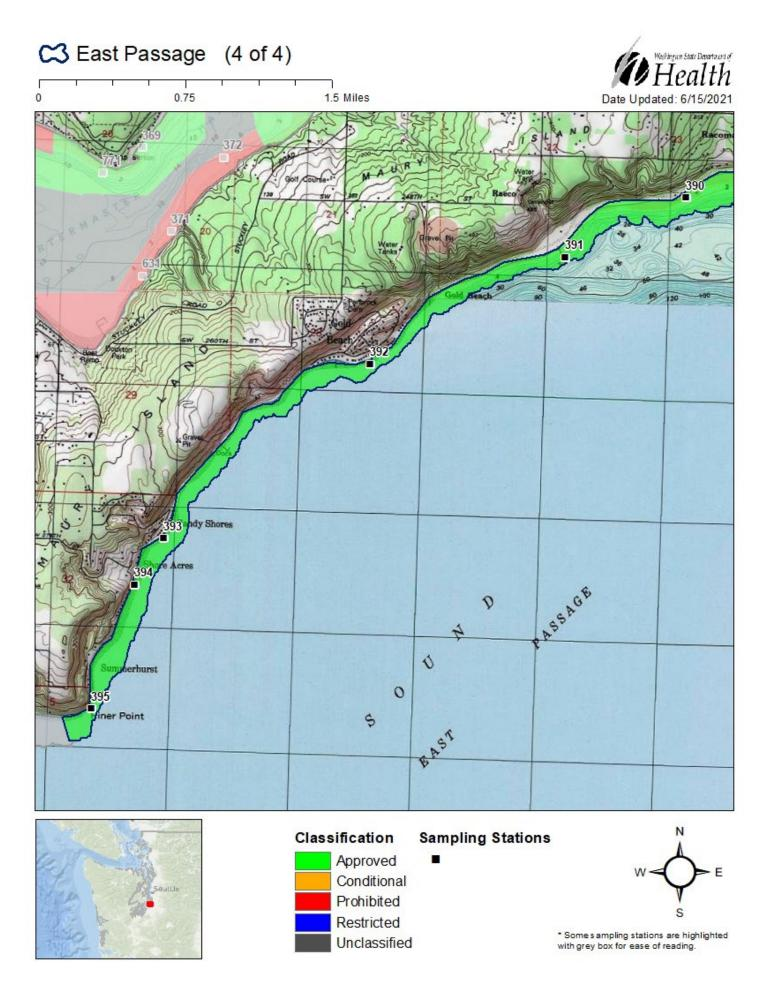
Unclassified

٦

1.5 Miles



Page 6 of 7 - Shellfish Growing Area Section 360-236-3330



Page 7 of 7 - Shellfish Growing Area Section 360-236-3330